

# **SIP-adus FOTs in Tokyo waterfront area**

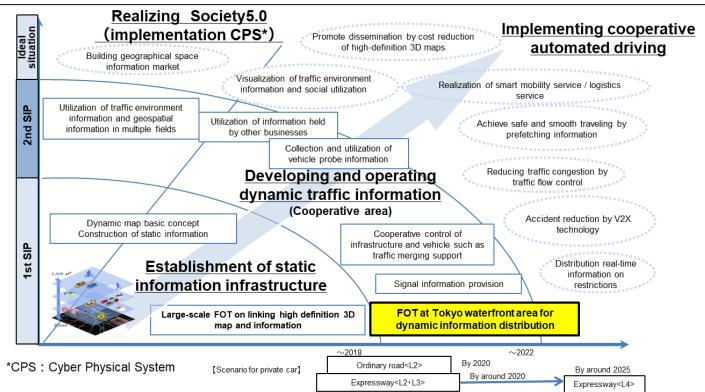
- Toward the realization of cooperative autonomous driving-

Masato MINAKATA (TOYOTA MOTOR Co.)



### **Roadmap for traffic environment information**

 Formulated "Traffic environment info. construction and utilization roadmap" and worked on standardization and practical application through demonstration experiments.

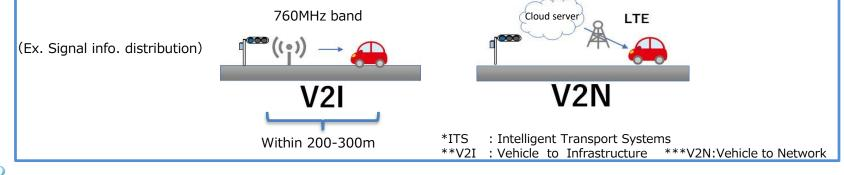


## **Initiatives through FOTs**



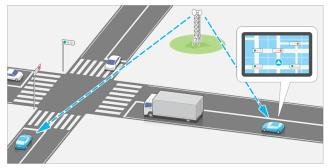
#### Construction of a mechanism for dynamic info. utilization using wireless communication

- Demonstration by narrow-range wireless communication (V2I \*\*) using a dedicated frequency band assigned to ITS \* applications to establish specifications for providing signal info..
- Demonstrate technical feasibility with wide area public network communication (V2N \*\*\*) to build a mechanism for collecting and utilizing private probe data from POV.

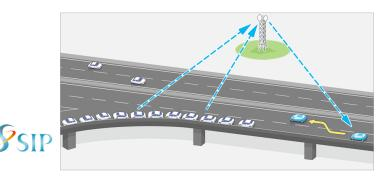


# Aiming through 21FY FOTs

- By utilizing traffic environment info., driver info. is provided, advanced driver assistance systems, and automated driving system application scenes are expanded.
- Driving support and autonomous driving on general roads using signal info. on a regional basis



• Smooth lane change by forecasting traffic lanes



 <u>Predict early guerrilla rainstorms</u> (Avoidance route, manual operation switching)

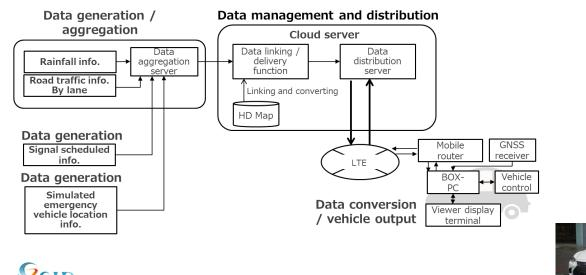


 <u>Warning and avoidance of approaching</u> emergency vehicles



## **Outline of 21FY FOTs**

- Utilize new traffic environment info. to expand the operation scene of AD vehicles in the Tokyo waterfront area
- <u>Building a new info. generation and</u> <u>distribution FOT environment in the Tokyo</u> <u>waterfront area through a public network</u> (V2N \*) in anticipation of practical use





# SIP-adus Workshop 2021 Thank you